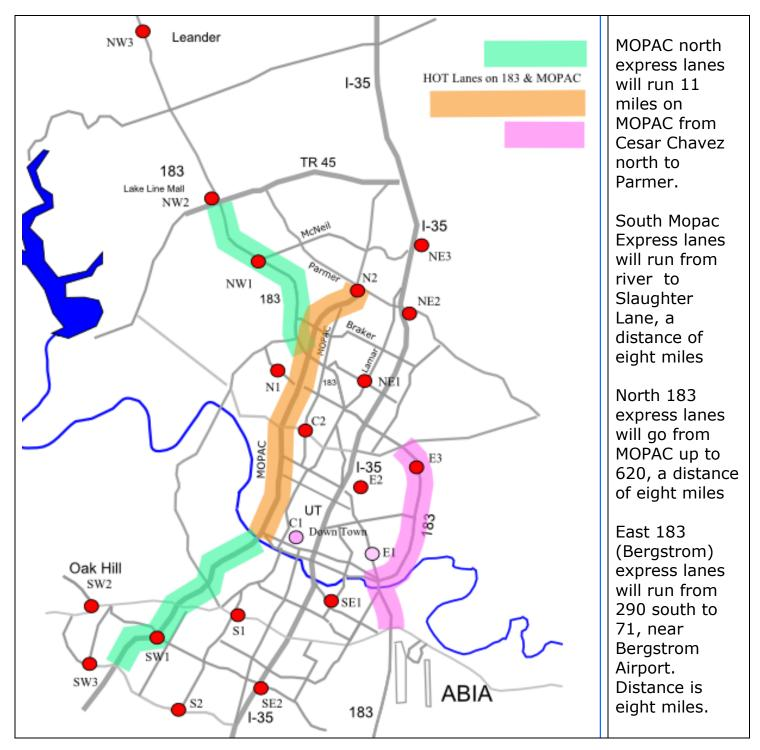
Sample Express Route Maps

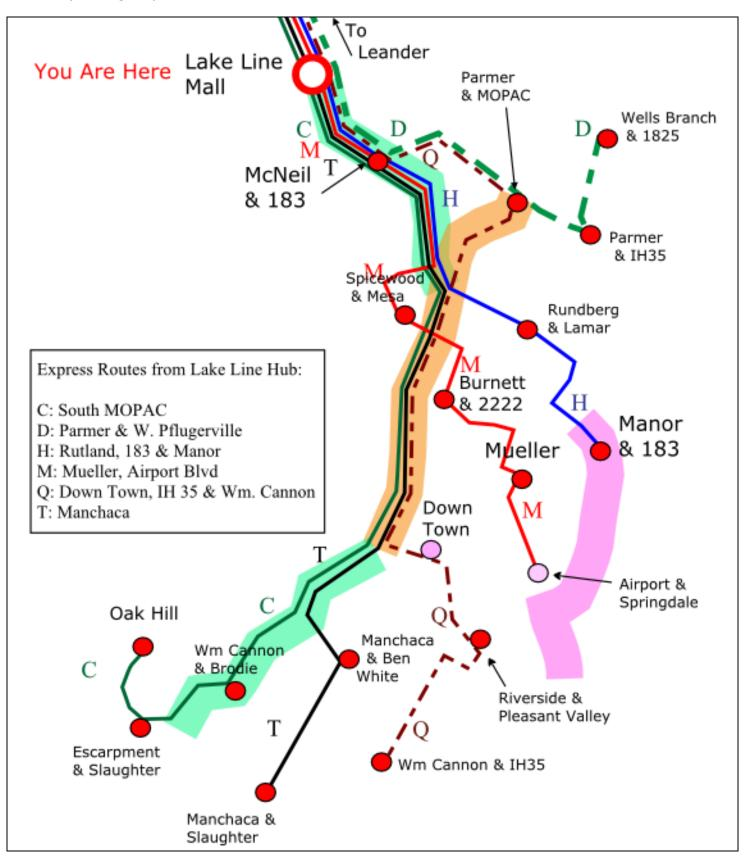
In the near future Austin will have 35 miles of express lanes as shown on this map below. The express buses that connect 20 hubs could cruise at 60 mph on these express lanes while cars in regular lanes are doing only 15 mph. The next ten maps show what express route maps will look like at sample hubs. Every hub would have its own unique map showing just those routes useful for getting to other hubs.



Page 1

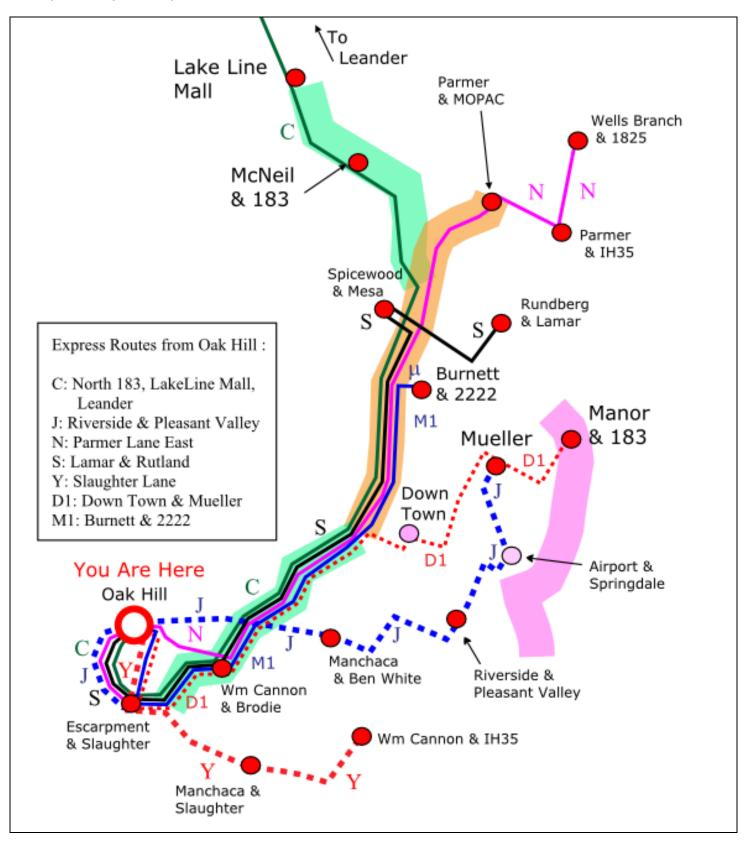
Express Routes from Lake Line Hub

From Lake Line hub six routes connect to 19 other hubs. All routes run at least part of the way along express lanes.

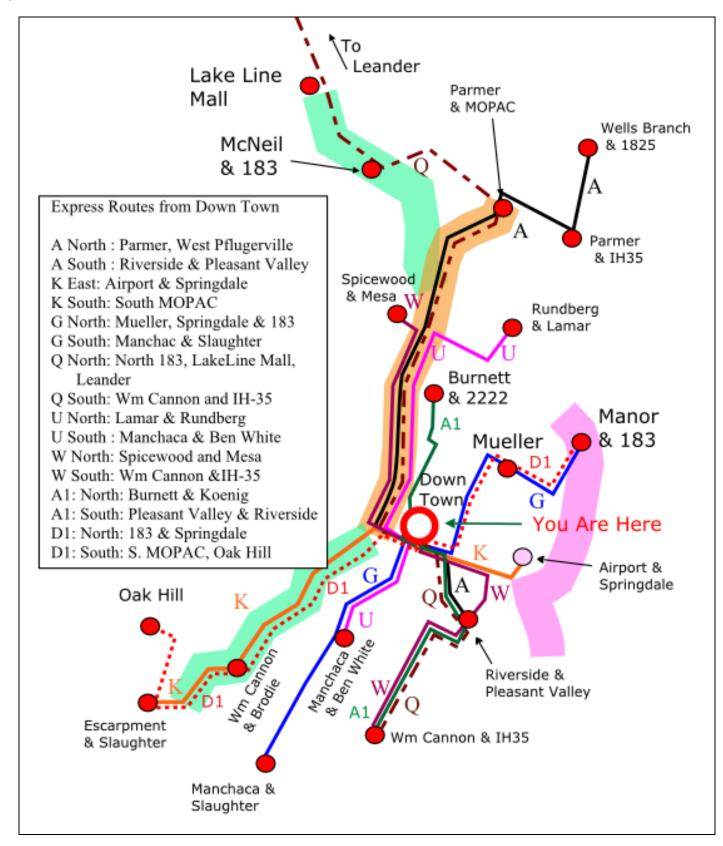


Express Routes From Oak Hill Hub

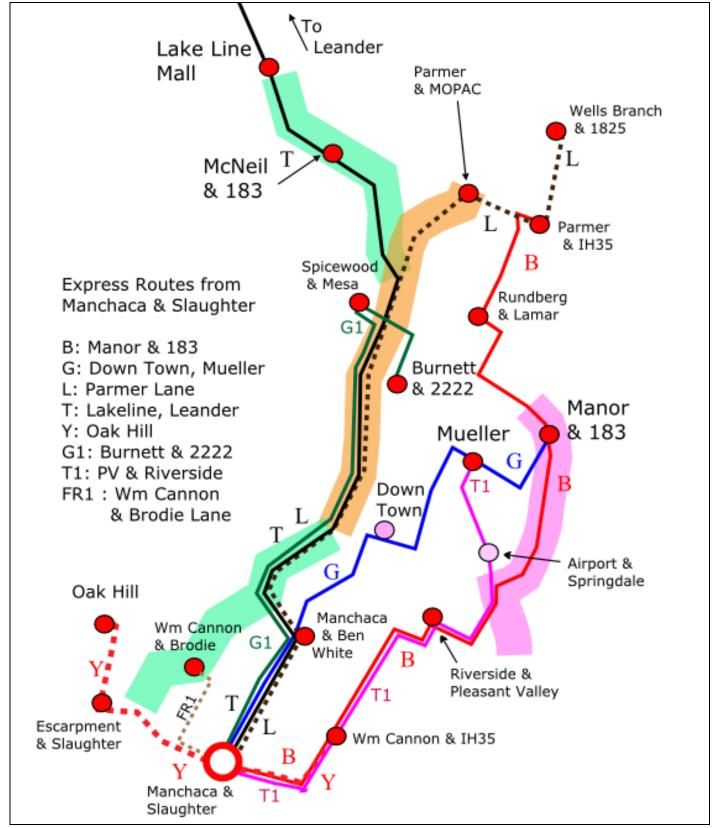
From Oak Hill hub seven express routes connect to 19 other hubs. Five of these routes run part way on express lanes.



From down town eight express routes connect to 19 other hubs. Six of these run on express lanes.

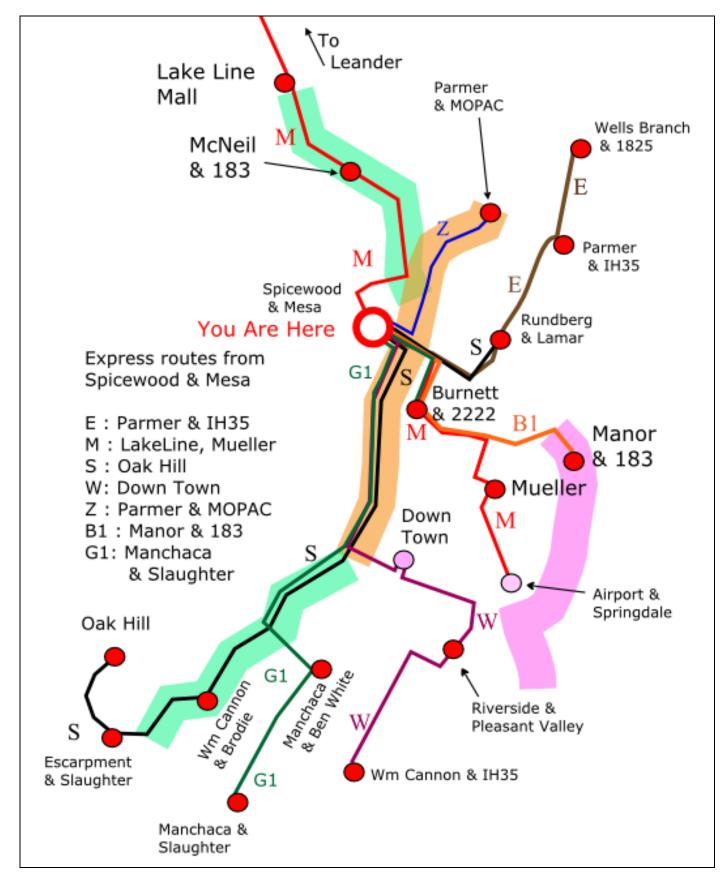


Express Routes from Manchaca & Slaughter Lane Hub. There are seven express routes you can use to get to 18 other hubs. Four of these express routes travel part of the way along express lanes.

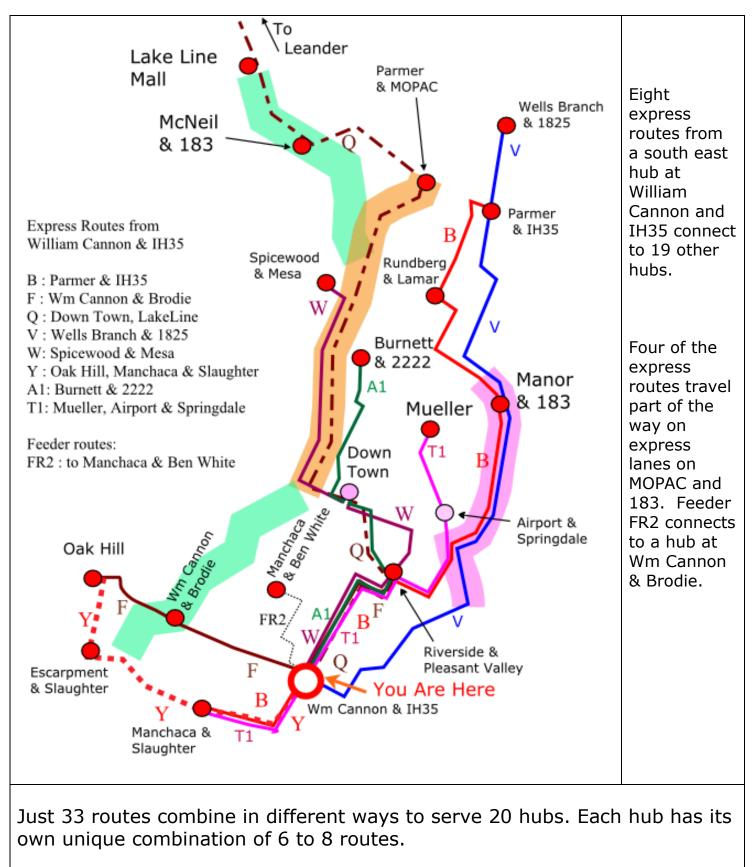


A feeder route, FR1, connects to nearby hub at William Cannon and Brodie Lane.

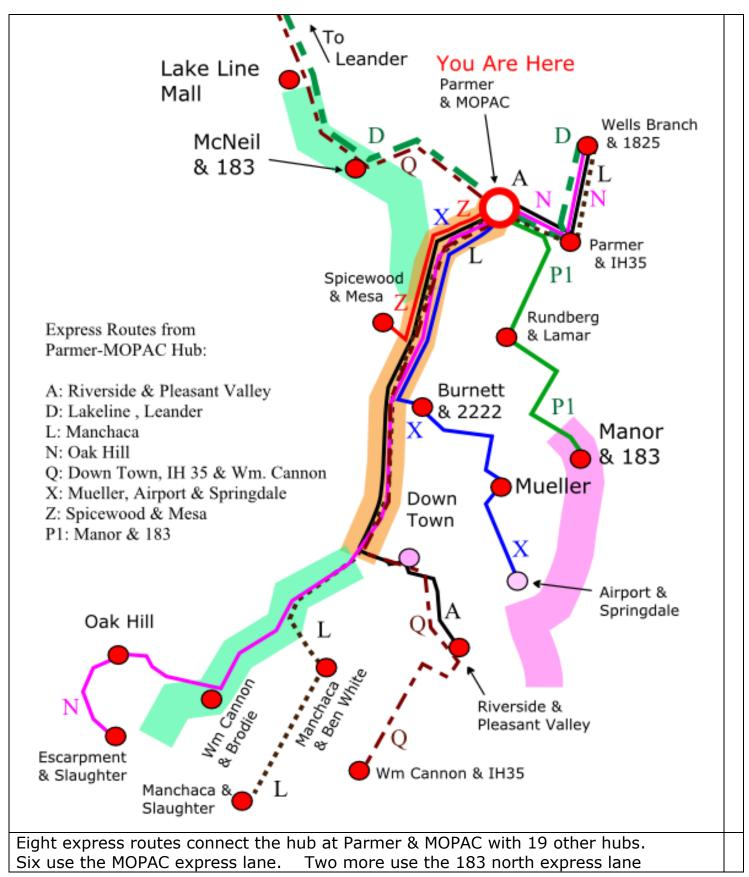
Express Routes from a Hub at Spicewood & Mesa: Seven express routes reach 19 other hubs. Four of these express routes travel along express lanes.



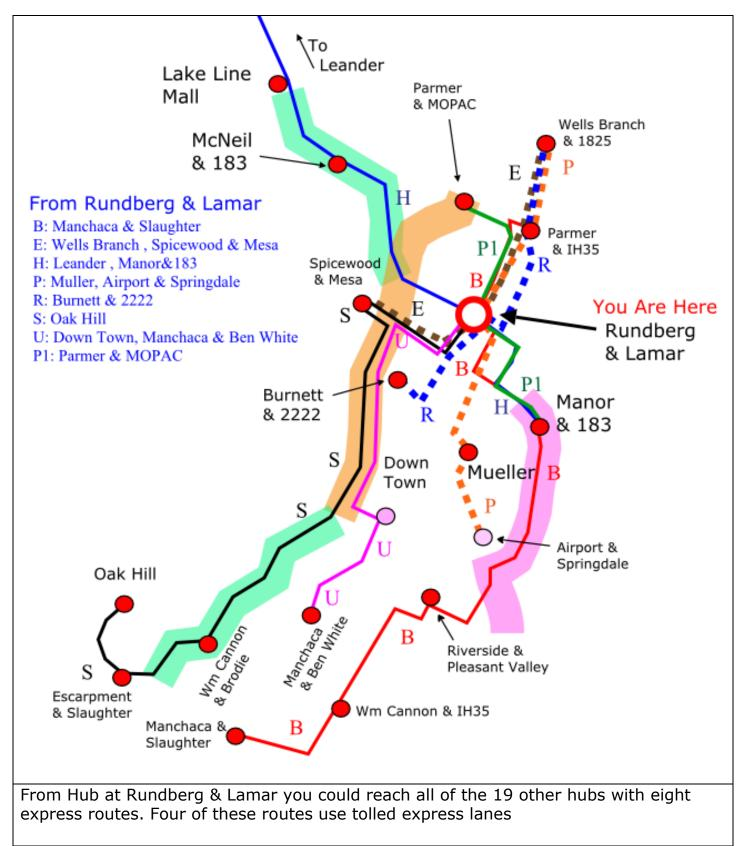
Express routes from Hub at William Cannon and IH-35



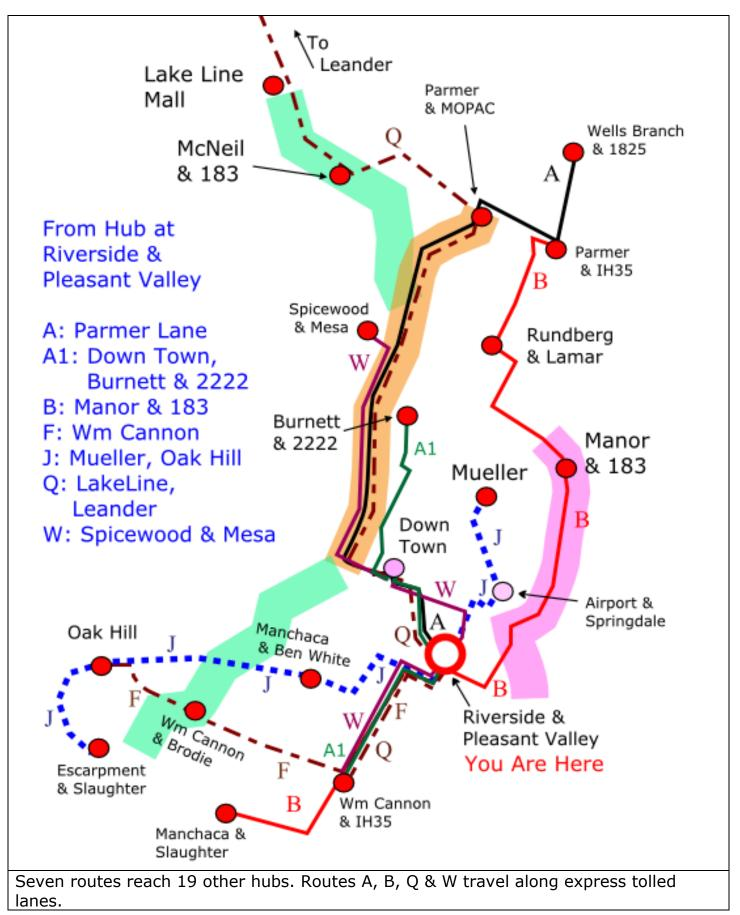
Express Routes from Parmer & MOPAC



Express Routes from Hub at Rundberg & Lamar

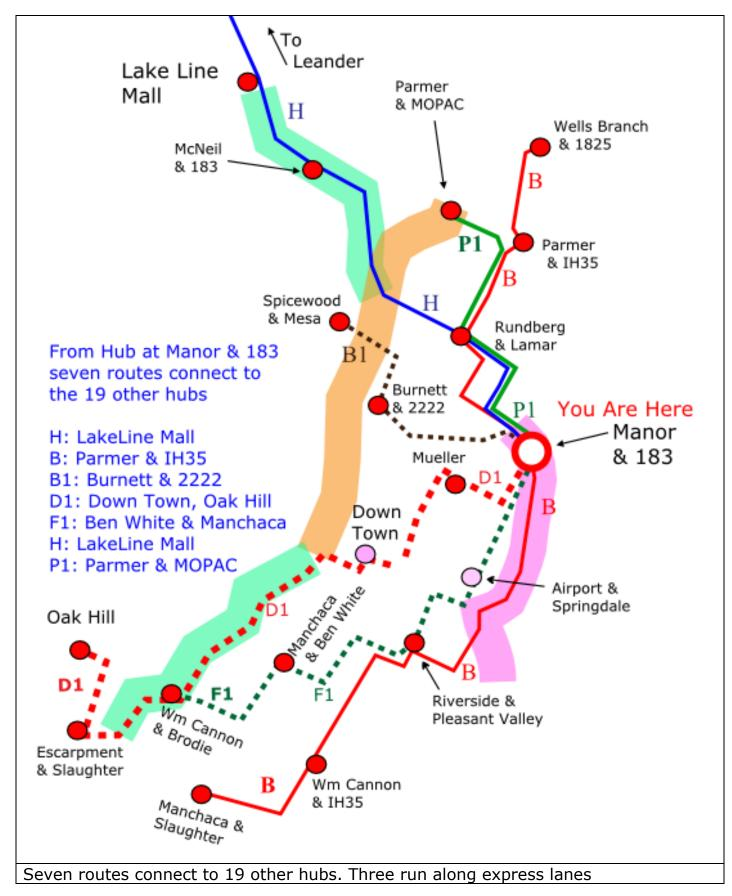


Express Routes from the Hub at Riverside & Pleasant Valley

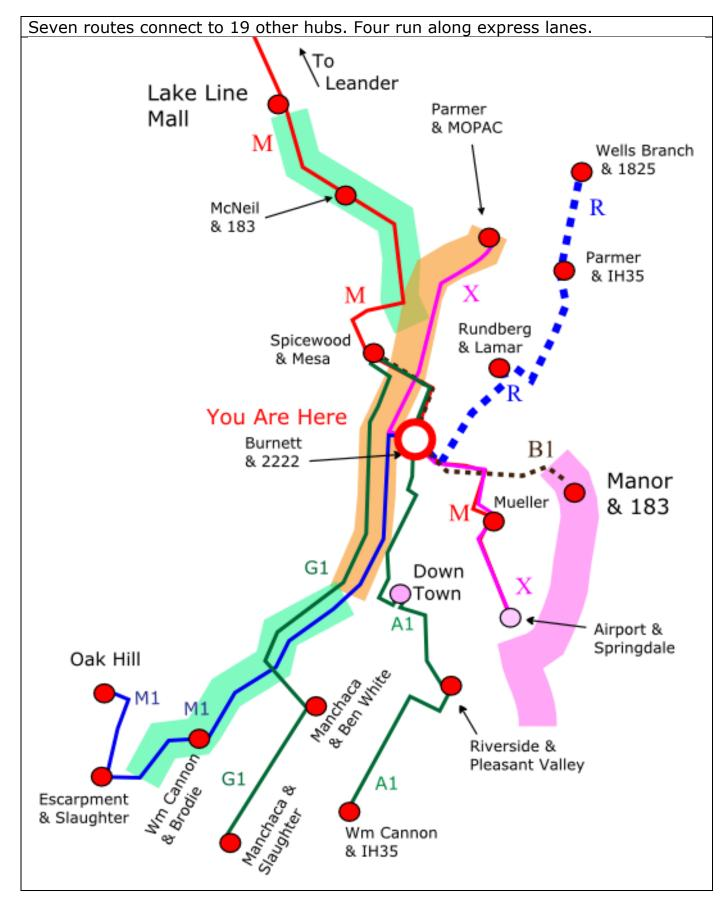


Express Routes from Several Hubs

Express Routes from a Hub at Manor & 183



Express Routes from a Hub at Burnett & 2222



Express Routes from Several Hubs <u>www.CMT4Austin.org</u> Richard Shultz August 2015 Page 12

Only routes that run part of the way on express tolled lanes are shown in map below. On the stretch of MOPAC between 2222 and Cesar Chavez there would be 11 routes sharing the one lane. If each route had 20 trips per hour that would be 220 bus loads per hour, or 8800 riders per hour. It would take 8 regular lanes with one rider per car and 1100 cars per lane per hour to move 8800 people per hour.

